To: Ontario Environmental Registry

From : VOW Voice Of the Whitebelt

Commenting on: Provincial Bill 150 as it relates to urban expansion by Regional Municipality Of Halton ROPA 49 and the Planning Statute Law Amendment Act, 2023 & the Official Plan Adjustments Act, 2023

The Whitebelt Farmers of Halton Hills thank you for this opportunity to reiterate our perspective and position on Urban Expansion in Halton Hills

. We are "**VOW**" the Voice of the Whitebelt and are grateful for the opportunity to continue to comment on the above matter. As the local stakeholders of the affected lands, our farms, we feel our views in their future planning should be taken into consideration.

On a Provincial level VOW supports the vision contained in "A Place to Grow: Growth Plan for The Greater Golden Horseshoe" and Amendment 1 " More Homes More Choice: Ontario's Housing Supply Action Plan"

On a Regional level, VOW has been following the Halton Official Plan Review and after careful consideration

a) **VOW supports Halton Region's Draft Preferred Growth Concept** as presented at the Feb 9th Workshop by Curt Benson, Director Planning Services and Chief Planning Official, Halton region, **(Attachment "A")** and

b) **VOW supports Halton Hills Council Resolution** July 6th & 13th being **Resolution 2021- 0150 (Attachment B")** This allows a Halton Hills urban boundary expansion of 350 gross ha. employment and 350 gross ha.of compact residential mixed use for development in mid to late 2030's up to 2051.

c) **VOW does not support** the Region's approved **ROPA 49** as submitted to the Province for a decision in 2022.

Our rational for our position is detailed below: :

- 1. Who is disagreeing? What is VOW?
- 2. Farming history in white belt Halton Hills,
- 3. The Politics of VOW OFA HRFA HAAC . ,
- 4 Urban Shadow farming problems & Urban Infrastructure
- 5 Cash cropping explained,
- 6 Local food supply survey
- 7 Corn over-supply & surplus land

8 Loss of agriculture land vs Urban Expansion9. Frustration of our local council wishes for Urban Expansion by Region 10 Conclusion

1 VOW is a recently formed and growing grassroots organization of 28 farm families, & farm operations located in the Halton Hills white belt. We collectively farm about 7,500 acres of which 3,906 is owned and another 3,580 acres rented, (Attachment "C").

2 Our families have been here for many decades, some families for many generations. We are the stakeholders most directly affected by the proposed urban expansion as it involves our farms are our business, our homes, our pensions, our retirement income, and our financial legacy to our children .We are geographically located in the proposed urban expansion area or abut the area.

However, there is a problem for the farming future of these lands in that as a group we are getting old and will soon have to stop farming and the young see no farming future in this urban shadow area. Who will be left to farm these lands? What is left of our little farming community is quickly disappearing as we are of the same age cohort. . Recently two of the remining social pillars sold their large farms to non-farmers. This trend has long been established and is irreversible. You can try to protect the farm but the farmers will be gone.

3 Neither the OFA, HRFA, nor HAAC represent our views and are not authorized to speak for us as and indeed cannot speak for us as they have neither asked our opinion of the official plan process nor given us any information and simply dismissed our viewpoint "as non- representative" This is why VOW was created, to give voice to the unrepresented Halton Whitebelt farmers the farming community in Halton Hills is a family divided on this important issue

As a former director on HRFA I found that the vast majority of my fellow directors owned small patches of farmland in the Greenbelt about 5km away from the proposed Whitebelt urban expansion area, and yet their strong voting majority at HRFA suppressed the wishes of the majority of the Whitebelt farmers (who were not-represented) that were located directly in the Proposed Urban Expansion area. In addition financial considerations also split Halton farmers as W hitebelt farmers preferred to conserve their large financial equity in their lands and did not want indefinite agriculture status for their lands which is the case for the Greenbelt farmers.

4. The situation of the white belt farmer in Halton is unique in that we are farming in the urban shadow of Metropolitan Toronto and Brampton, Difficulties are: development induced water shortages, water quality, large and slow farm equipment having to navigate narrow roads with heavy traffic, increased traffic as Vision Georgetown builds out,, Peel's trucking restrictions, municipal and environmental restrictions such as MDS Minimum Distance Separation and NHS Natural Heritage System, onerous permits for farm building expansion or farm run businesses etc).

Complicating this is the competition from construction activity on roads being

widened (Trafalgar Rd., Ninth Line, Steeles and Winston Churchill Rd. and the installation of water and sewer lines on Trafalgar Rd. and Eighth Line from 10 Side Rd. to Steeles Ave. .

(See Attachment "D")

These white belt lands are and will increasingly be infrastructure dense (lakebased water system, sanitary storm sewers, upgraded and widened roads. These lands abut provincial level gas lines, hydro lines, CN and CP rail lines, and Highways 401, 407, and potentially Hwy 413.and are more suitable as development land rather than urban shadowed farm land Farming here is very difficult and dangerous.

5 Cash cropping is the largest farm model in the Halton and harvests beans, corn, and wheat, mainly for export. Large machines do the planning, spraying and harvesting. work with minimal manual labour. It only takes a few farmers who have large machines to work anywhere form 1,000 to 15,000 acres profitably. Local farmers work their own land and rent additional land assembled by developers and investors. As a quick financial summary 1,000 acres generally will gross \$1,000,000 of crops with profits of \$300,000 (in a good year) of which maybe \$100,000 goes to general taxes. In a bad crop year there can be losses. A study of the 2,000 acres south of Halton Hills (Attachment "E") revealed that 90 % of the grain crop is trucked a short distance to JRI (Richardson's) Hamilton Harbour Port and then shipped via St Laurence Seaway worldwide. Nothing goes onto the local grocery shelf from these lands. These lands do not factor in the protection of the "Local Food Supply"

6 Ontario harvested 2,100,000 ac of corn in 2021 of which 1/3 or 700,000 ac went to ethanol production, the same ethanol put into gasoline and burned by polluting cars. Compare that 700,000 ac to the 5,400 ac proposed urban expansion for Halton Hills, les than 1 %.

With the quick transition to electric cars we will not be needing all 700,000 a. We literally have grain to burn, rendering the 700,000 ac surplus to food production. On a much larger scale 33,000,000 Ac in the US (40% of the 2021 crop of 82 million Ac) will be converted to Ethanol. .In north America alone these 33,700,000 surplus ac will need to be repurposed and/or the government will have to pay farmers not to plant corn so prices don't collapse taking farms and farmers into bankruptcy. .US farm subsidies will put Ontario farmers at a huge disadvantage just to survive.

7 The proposed Halton Urban expansion area of 5,400 acres for future growth from 2031 to 2051, a span of 30 years, works out to a daily loss of 0.5 Acres, one half acre, for use as industrial, residential, or institutional use, for the greater good of the society and the community. This is what is proposed in the Regional Planners Feb 9 2022 Workshop and Halton Hills Council Resolution 2021-0150. Surely this is not too much to ask.

9. What are the benefits of growth? Can you imagine if the Town of Oakville had a negative policy of "No Expansion" in 1950 and voted to preserve as agriculture the 487 acres of farmland that was to become the site of the future Ford Car Assembly? Today, in hindsight, the scale of the lost jobs and tax revenues is unimaginable.

Today should not Halton Hills, as well as Milton, be allowed the same opportunity to attract very large employers with a large inventory of shovel-ready employment land? While Halton Hills and Milton councils both voted in favour of this growth they have been frustrated by the highly politicized majority position of Oakville and Burlington at regional council. There is something politically wrong here on the regional level that requires provincial guidance, perhaps Halton needs two official plans Halton North and Halton South to truly reflect the will of the local towns councils.

10 In conclusion, farming, and the social fabric, in the Urban Expansion area of Halton Hills has been in decline for years and has been reduced to cash cropping grains by big machines. The local cash crop grains are exported and do not form part of the "local food supply". Halton Hills would be enriched form a tax and job perspective by having large tracts of shovel ready developable land for new industries, some that do not even exist today but will exist during the 2031 -2051 span of the Offical Plan.

Not only should the next generation to be well fed, but also well housed and well-employed The only logical choice is to support

a) Halton Region's Draft Preferred Growth Concept as presented at the Feb 9th Workshop by Curt Benson. (Attachment "A") and

b) Halton Hills Council Resolution July 6th & 13th being Resolution 2021-0150 (Attachment B")

And the province should implement the will of Halton Hills council when legislation is passed in respect of the following bill(s)

: Provincial Bill 150 as it relates to urban expansion by

Regional Municipality Of Halton ROPA 49 and the Planning Statute Law Amendment Act, 2023 & the Official Plan Adjustments Act, 2023

Yours truly

VOW per: Frank Varga Trafalgar Ten Grain Farm Ltd. Frank Varga, President Halton Nine Grain Farm Ltd Frank Varga, President

Attachment "A" Page 1 of 2

Integrated Growth Management Strategy

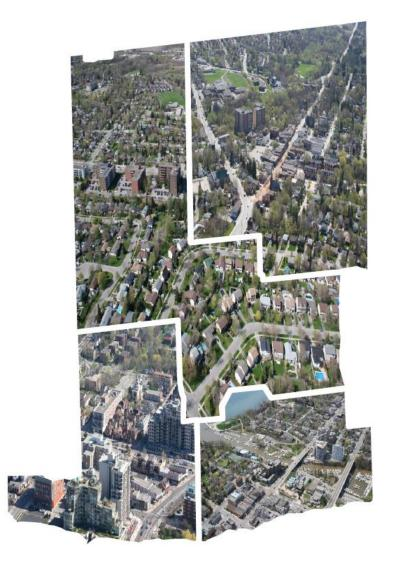
Preferred Growth Concept

Background Information & Draft Recommendation

Regional Council Workshop

Halton.ca (311

February 9, 2021



You Tube

linl



Attachment "A" Page 2 of 2

The Policy Areas and Strategic Growth Areas where growth is directed through the Preferred Growth Concept are identified on the adjacent map.

Amount, Type, & Location of New Urban Land Need

Municipality	Community Area	Employment Area	Total New DGA		
Milton	710 ha	670 ha	1,380 ha		
Halton Hills	410 ha	400 ha	750 ha		
Total	1,120 ha	1,070 ha	2,190 ha		

Legend

Policy Areas

- **Delineated Built-Up Area**
 - **Designated Greenfield Area**
 - **Existing Employment Areas**
 - New Community Area

New Employment Area

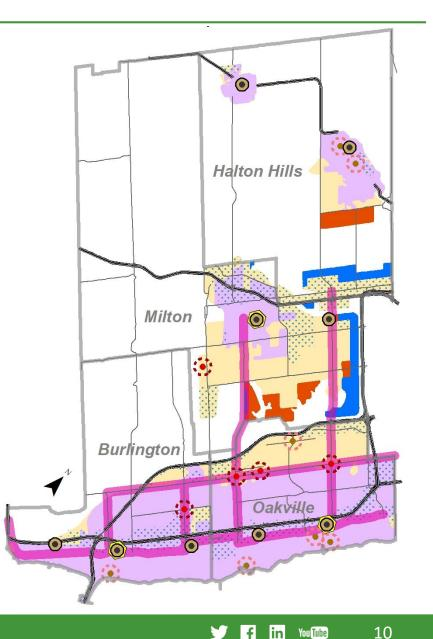


Strategic Growth Areas

- Urban Growth Centre
- \bigcirc Major Transit Station Area
- Primary Regional Node
- Secondary Regional Node

Halton.ca (311

Regional Corridor



Attachment "B" Page 1 of 3



THE CORPORATION

OF

THE TOWN OF HALTON HILLS Special Council

Resolution Number

Title: REPORT NO. PD-2021-0045

Date: Tuesday, July 6, 2021

Note: Comments for MOE by Author are in Red Text (Update Oct 1 2022) This vote approved basically Concept 2 on the map on page 3 below.

Moved By	Councillor J. Fogal
Seconded By	Mayor R. Bonnette

THAT Report No. PD-2021-0045 dated June 30 2021 regarding the Halton Region Official Plan Review – Growth Concepts be received;

AND FURTHER THAT the Town continue to advance a three-pronged growth strategy to the 2051 planning horizon comprised of the following elements:

- Intensification inside the Georgetown and Acton Built Up Area (BUA) with a focus on key strategic growth areas such as the Georgetown GO Station/Mill Street Corridor, Downtown Georgetown, the Civic Centre District, the Guelph Street Corridor and Downtown Acton/Acton GO in accordance with locally approved policies as may be updated from time to time;
- Compact residential and mixed-use development within Designated Greenfield Areas (DGA);
- Development within designated Employment Areas;

AND FURTHER THAT in keeping with the general findings and objectives of the Town's Employment Lands Needs Study (2020), Economic Development and Tourism Strategy (2021), Foreign Direct Investment (FDI) Strategy (2020), and the Business Concierge Program (2021), the Region of Halton be advised that Council is supportive of the provision of approximately <u>350 gross hectares of additional</u> employment lands net of the Natural Heritage System within the Town to the 2051 planning horizon;

AND FURTHER THAT building on the strategic location, development and investment attraction momentum, and designation as a Provincially Significant Employment Zone in accordance with A Place to Grow: The Growth Plan for the Greater Golden Horseshoe, the Halton Hills Premier Gateway be prioritized for the location of additional employment lands to the 2051 planning horizon;

AND FURTHER THAT in keeping with the complete communities provisions of A Place to Grow: The Growth Plan for the Greater Golden Horseshoe as well as the general direction set out in the Town's Strategic Plan, the Region of Halton be advised that Council is supportive of a modest expansion to the Georgetown Urban Area, similar in scale to that approved through the Sustainable Halton process

Attachment "B" Page 2 of 3

(ROPA 38 and OPA 10) of approximately 350 gross hectares net of the Natural Heritage System to accommodate compact residential and mixed use development once the existing DGA are substantially built out in the mid to late 2030s along with providing opportunities for the proposed redevelopment of the Georgetown Hospital;

AND FURTHER THAT any phasing provisions do not preclude the early redevelopment of the Georgetown Hospital and other ancillary uses, and Region of Halton be requested to work with the Town of Halton Hills, Halton Healthcare, Ministry of Health and Long Term Care, the Ministry of Municipal Affairs and Housing and other stakeholders to expedite the proposed redevelopment of the Georgetown Hospital;

AND FURTHER THAT any new additional urban lands be subject to appropriate phasing policies to ensure a seamless and moderate scale and pace of development is in keeping with the direction set in the Town's Strategic Plan and Official Plan;

AND FURTHER THAT development be in accordance with the Town's Green Development Standards as updated from time to time and low carbon opportunities continue to be pursued in keeping with the direction set out in the Town's Strategic Plan, the Official Plan and the Low Carbon Transition Strategy once finalized;

AND FURTHER THAT the Region of Halton be requested to work with the Town of Halton Hills, Ontario Ministry of Agriculture, Food and Rural Affairs, Halton Region Federation of Agriculture, the farming community and other key rural stakeholders to develop policies that recognize and enhance the role of the farming community in maintaining key natural heritage features and the broader Natural Heritage System, as well as good farming practices and the contribution it can have on reducing the effects of climate change;

AND FURTHER THAT the Region of Halton be requested to work with the Town of Halton Hills and the farming community and other rural stakeholders on maintaining and growing the viability of farming in Halton Region, especially in near urban areas on a variety of issues including potable water supply, farm equipment traffic movement, runoff and drainage, and other farming conflicts;

AND FURTHER THAT the foregoing recommendations be utilized by the Region of Halton in the development of a Preferred Growth Concept for purposes of updating the Regional Official Plan to the 2051 planning horizon.

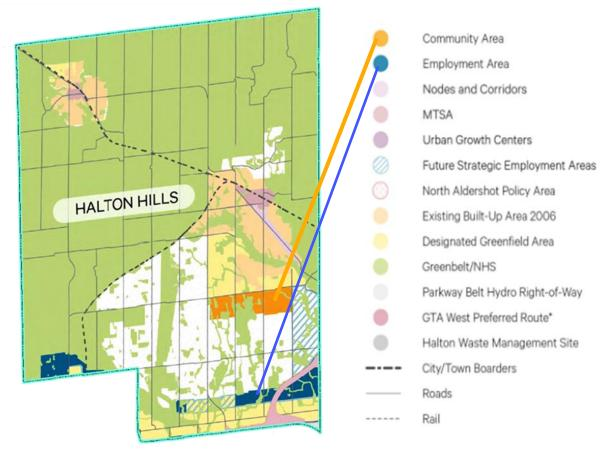
Mayor Rick Bonnette

Attachment "B" Page 3 of 3

This is the Town of Halton Hills Recommended Concept 2 from Page 1 Concept 2 – 70% Densification/Limited Greenfield Expansion

This Concept proposes:

- a minimum of 50% of all new housing will be located within the existing BUA
- all new DGA would be planned for a density of 65 persons and jobs per ha
- additional 20% densification between 2031-2051 (70% total)
- Region-wide total of 106,700 apartments
- Region-wide total of 68,000 ground-related units
- Total estimated Region wide Community Area DGA of 730 ha
 - Halton Hills estimated share of 330 ha (approximately 1 Vision Georgetown)
- Total estimated Region wide Employment Area DGA of 1,100 ha
 - Halton Hills estimated share of 500 ha



*Current preferred route, subject to change

Attachment "C" Page 1 of 4

ATTACHMENT "C"

VOW- Voice Of the Whitebelt

Oct 1 2022

	vow-voice of the whitebeit
	The undernamed farmers & farm operations support both the
	Halton Hills Council Resolution 2021-0150 July 6 th & 13 2021
	&
	Halton Region's Draft Preferred Growth Concept (PGC)
	and Draft Land Needs Assessment (LNA).
L	Don Rowntree , Via Pax Farm
	Valentina Farms
3	Bill Hewson, Treeola Farms
ŀ	Harry Brander, Brandalea Farms Inc
5	Will Brander , Brandalea Farms Inc.
5	Bob & Mary Merry, Merrybrook Farms
,	Paul Jean Jamie Laidlaw, Laidlawn Farms
3	Ted Tracy James Robinson
	Jeff Williamson
)	Reverend Fraser Williamson
	Neil & Lori Monkman
	Holly Monkman
	Doug Wanless, Pleasantlea Farm
	Ralph Monkman, Pleasantlea Farm
'	Naomi Murphy
	Andrew Kunica, Falgarbrook Farm
	Richard Kunica, Richland Farm
	Tim Kunica
	Frank Varga, Halton Nine Grain Farm
	Frank Varga, Trafalgar Ten Grain Farm
	Chris Varga, Varga Family Farm Partnership
	Robert Susan Ryan McClure; Clurehaven Farms
	Denise McClure
	Tom & Judy McDonald, Locust Grove Farms
	John Zdunic, Agram Farms
1	Connie Walkem
'	Bill and Daniel Perry
	Halton Hills Whitebelt acres Owned 3,906
	Halton Hills Whitebelt acres Rented 3,580

Total Whitebelt Acres Farmed 7,486

Attachment "C" Page 2 of 4



We're 30 years too late to preserve farmland': Halton Hills farmers speak out in favour of Halton growth plan

Local farmers in favour of growth on agricultural land

Melanie Hennessey

Independent Free Press Monday, February 7, 2022 Over two dozen farmers have banded together in support of Halton's growth plan that proposes future development on what's currently farmland.

The group, which calls itself the Voice of the Whitebelt (VOW), is speaking out about its position as regional council gears up to decide on the plan that calls for an expansion of the urban boundary to accommodate housing and businesses to 2051.

Attachment "C" Page 3 of 4

VOW's 26 members say they work more than 6,000 acres of land in the Halton Hills whitebelt — the area that doesn't fall within the greenbelt or existing settlement areas.

The farmers are collectively expressing concern about the ever-increasing hardships of farming in proximity to urban areas, and encouraging regional councillors to support the proposed residential and employment growth on whitebelt lands "for the greater good of the community."

"Most of us are nearing retirement with limited or no further family member to continue farming," said local farmer Robert McClure in a letter he penned to regional council on behalf of VOW. "Our farms are our business, our homes, our pensions, our retirement income, and our financial legacy to our children."

He noted that farming in the urban shadow is "very difficult," with challenges such as: heavy traffic and narrow roads not being compatible with farm equipment, water shortages from wells running dry, municipal and environmental restrictions, and a lack of supportive agricultural infrastructure.

"The farming infrastructure like machinery dealers, feed stores, veterinary services, cattle breeders — they have all left (Halton), and you can't convince any of them to come back," said McClure, noting some farmers who want to continue are also moving out to more agriculturally focused areas of the province.

"The next generation of prospective farmers have limited opportunities to build successful, sustainable farming operations in Halton Region."

The group's message comes as a contrast to the one being put forth by citizens' coalition Stop Sprawl Halton (SSH), which has supporters throughout the region who are fighting to preserve farmland and promote growth within existing urban boundaries.

Among SSH's key arguments are that: Halton's growth can be accommodated on the thousands of acres that have already been approved for development, planners should focus more on increasing density within the current urban boundary, and designating farmland for growth runs against the climate emergencies declared by Halton and the four local municipalities.

Attachment "C" Page 4 of 4

Farmer Don Rowntree said while stopping sprawl and saving farms is a great idea, he contends that "regrettably, we're 30 years too late to preserve farmland for farming purposes."

He and wife Robin have a cattle farm in south Georgetown and also do hay and cash cropping. He echoed the concerns raised by McClure and explained that carrying on with day-to-day farm operations has become increasingly difficult in the face of nearby growth.

"Slow-moving tractors and (farming) implements are not welcomed by the majority of Halton residents," he said, noting a road he commonly used to take crops to a Caledon grain mill is now off limits due to a truck restriction. "We have had to increase our liability insurance again — another added expense. City traffic and farm equipment do not mix."

With no family members to take over when they retire, Rowntree said that "selling our farms to an interested farmer is highly unlikely as there are so many other true farming areas in Ontario with higher yields and not all of our constraints."

The preferred growth concept put forth by Halton staff says an additional 5,238 acres are needed in Milton and Halton Hills for new community and employment lands to support growth targets prescribed by the province.

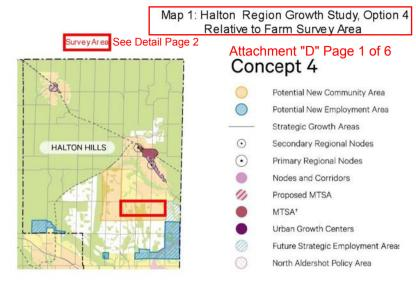
While regional council was originally set to vote on the matter Feb. 9, the decision has been rescheduled to a future meeting, with the February session now serving as a council workshop.

STORY BEHIND THE STORY: Amidst an impending regional council vote on expanding Halton's urban boundaries and a growing push against that, we wanted to share how local farmers felt about the issue.

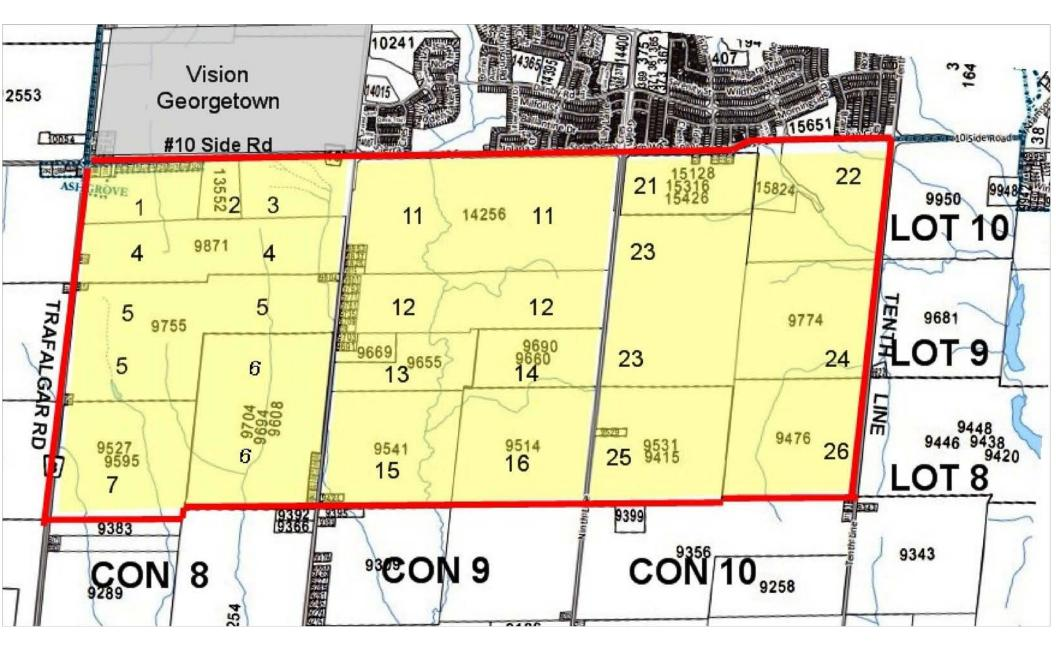
Headlines newsletter

Top stories delivered to your inbox.

<u>Melanie Hennessey</u> is a veteran of community journalism. She covers regional politics in Halton and writes on a wide range of issues in Georgetown and Acton. Reach her at <u>mhennessey@metroland.com</u>.



Map 2 : Farm Survey, Statistics and Analysis of 1,800 Acre Halton Hills 2020 Crop Year Attachment "D" Page 2 of 6 by Crop Type, Land Productivity, Crop Sale / Crop Destination



Prepared by Trafalgar Ten Grain Farm Ltd c/o Frank Varga April 9 2021

Spreadsheet 1 Farm Survey, Statistics & Analysis 1,855 Ac Halton Hills 2020 Crop Year by Crop Type, Land Productivity & Crop Sale relying on "Best Efforts" Data Gathering

Land Use and Productivity Analysis for Halton Hills Farms from Trafalgar rd to 10th Line, From #10 Side Rd south 1.8km. ESQUESING COUNTY Con VIII & Con IX & Con X Lots 10 & 9 & 8. See attached map. Best Estimate for 2020 Crop Year

OWNER	Gross Ac	Rural	Tillable	Ac Non	Beans	Yield	Beans	Grain Corn	Yield	Corn Crop	Wheat	Elevator	JRI	Wdrll	Wdrll	CC Hours	
		Lots Ac	Acres	Tillable	Plant Ac	Bu/Ac	Bushes	Plant Ac	Bu/Ac	Bushels		JRI Corn	Beans	Corn	Beans	Worked	Past
AshG	35		22		22	40	880								880	13.2	
Gus	16		11		11	40	440								440		
Tony	42		38		38	37	1,406						1,406			22.8	
TTGF	102		80		80	42	3,360						3,360			48	
BTY	155		100		75	40	3,000	25						3,750	3,000	60	
HHI	150		110		55	42	2,310	55				11,000	2,310			66	
WW	105		90				-	90	150	13,500		13,500					
Rural Lots Est	14		0														
BLOCK TOTALS	619	14	451	154	281		11396	170		28,250	0	24,500	7,076	3,750	4,320	216.6	
Tillability			72.86%	24.88%													
	100		4.05		4.65	50	0.050								0.050		
MTMY	199 98		165 87		165	50	8,250 850	10	200	2.000				2 000	8,250	99	
VIA Wisp	98 43		23		17 23	50 50	1,150	10	200	2,000				2,000	850 1,150	52.2 13.8	
HNGF	43		42		23	50	1,150	42	171	7,182		7,182			1,150	25.2	
Dark	101		67		42	50	2,100	25				7,102		5,000	2,100	40.2	
Junito	101		96		96	50	4,800	23	200	3,000				3,000	4,800	57.6	
Rural Lots	24	24	0		50	50	4,800				-				4,800	0	
Block Totals	617.1	24	480	113.1	343		17150	77		14,182	0	7,182		7,000	17,150	288	
Tillability	017.1	24	77.78%	18.33%	343		1/150	,,,		14,102		7,102	_	7,000	17,150	200	
Thiability			77.7870	10.3370													
GShCtrsLtd	51		45		45	40	1,800								1,800	27	
HH S McGln	78		50		43 50	40	2,000								2,000	30	
Hew	152		148		148	45	6,660								6,660	88.8	
Zen	105		91		91	40	3,640								3,640	54.6	
Via ET	103		85		51										5,515	51	
Via ET	105		100				-	25	200	5,000				5,000		60	
Rural Lots	25	25												,			
	619	25	519	75	334		14100	25		5,000	0	-	-	5,000	14,100	311.4	
Tillability			83.84%	12.12%													
All 3 Block Totals	1855.1	63	1,450	342	958			272				31,682	7,076	15,750	35,570	816	2
All Land by % Tillab	ility		78.16%	18.44%											· · · ·	Hours	
TOTAL ACRES	1,855				Beans Ac		Beans Bu	Corn Planted			Wheat				Hay /pasture	/ cover	
Farmed	1,450	Ac			958		42,646	272		47,432							
Rural Lots	63				Price/bu	\$14.00	\$ 597,044	Price/bu	\$6.00	\$ 284,592				0	per acre	\$1,000	\$ 220,0
Woodlot Wetland	342						Use \$597,044					30 cows		local use \$1		export \$110	
Hedgerow Lanes Fa		Ponds							1			30 calves bor	n spring / se			Local 85 ac l	-
			<u> </u>		TOTAL CRO	P VALUF	\$ 1,101,636										.,
																	1

Attachment "D" Page 4 of 6

Farm Survey, Statistics & Analysis of 1,800 Acres Halton Hills 2020 Crop Year by Crop Type, Productivity, and Crop Sale

Why This area, this boundary	1. If there is ex	pansion tth	en this may be a	rea. See Map 1						
	2.The author a	and his neig	hbours farm this	area so accurate	e data is readily ava	ailable. through	n personal contac			
					-					
Acres under study	1855	Acres								
Acres tillable / farmed	1450		Tillable %	78%						
Rural Residential small lots	63		Rural	3%						
Non tillable - (see below)	342		Non Tillable	18%						
# Farms / Properties in area	19									
# Farmers / Farm operations	11									
Participating in Survey	8	farmers	1450	Acres						
Farmer non-reachable	3	farmers	275	Acres						
Value of crop	\$ 1,101,636				1					
Export (Europe Asia)	\$ 881,636	Grains	80.0%	%of Harvest	1					
Export USA	\$ 110,000	Нау	10.0%	%of Harvest]					
Local (Note 1)	\$ 110,000	Нау	10.0%	%of Harvest						
Labout hours (Est)	816	Represents	s work of 1 farm	er for 20 X 40 ho	our weeks STRICTLY	FIELD TIME C	OUNTED			
Note 1		One farmer with medium to large operation can work 2,000 acres per year								
		using big r	modern farm ma	chinery (see atta	ached picture 1).					

Crops Anaylsis	Acres	Bushels	\$/Bu	С	rop value	Local Use	Ontario	
Soybeans - grain	\$	- \$	- \$; -	\$-	\$	
Corn - grain		- \$	- \$	- 5		÷ -	\$	
Wheat	\$	- \$	- \$		-	\$ -	\$	
Hay/straw/oats	\$	- \$	- \$	- 5	5 -	\$-	\$	
carrots	\$ NL	- \$	- \$	- 5	- 6	\$-	\$	
potatoes	\$	- \$	- \$		\$ -	\$-	\$	
ettuce	\$	- \$	- \$	- 5	> -	\$-	\$	
cabbage	\$ NL	- \$	- \$	- 7	\$ -	\$-	\$	
fruit trees	\$	- \$	- \$	- 7	\$ -	\$-	\$	
grapes	\$	- \$	- \$	- 7	\$ -	\$-	\$	
vegetables	\$ NL	- \$	- \$	- 9	\$ -	\$-	\$	
dairy	\$	- \$	- \$	- 7	\$ -	\$-	\$	
poultry /eggs	\$	- \$	- \$	- 7	\$ -	\$-	\$	
pork	\$ NL	- \$	- \$	- 7	> -	\$-	\$	
peef / calves Note 1 Hay Crop		110		0	\$ 110,000	\$ 110,000	30 calves	
amb	\$	- \$	- \$	- 5	5 -	\$ -	\$	

Note 1: This excludes 30 calves sold to feedyard but calves ate local hay and grain, Analysis beyond scope of study



Load Truck to JRI



Picture 2

Attachment "D" Page 6 of 6

Load Halto

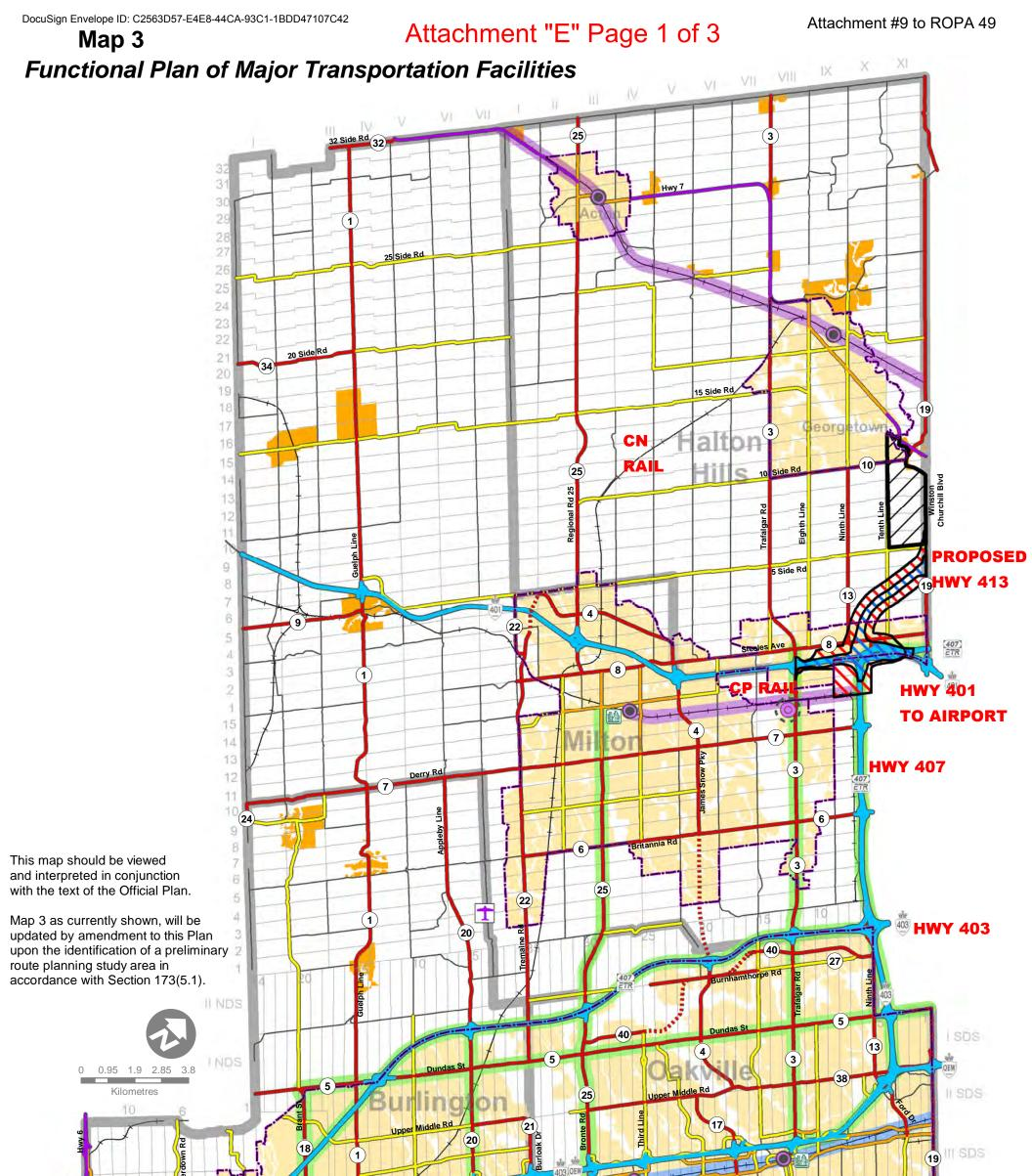
Halton Hills Grains Onto Lakers at JRI Terminals in Hamilton for SHipment to Sorel Quebec

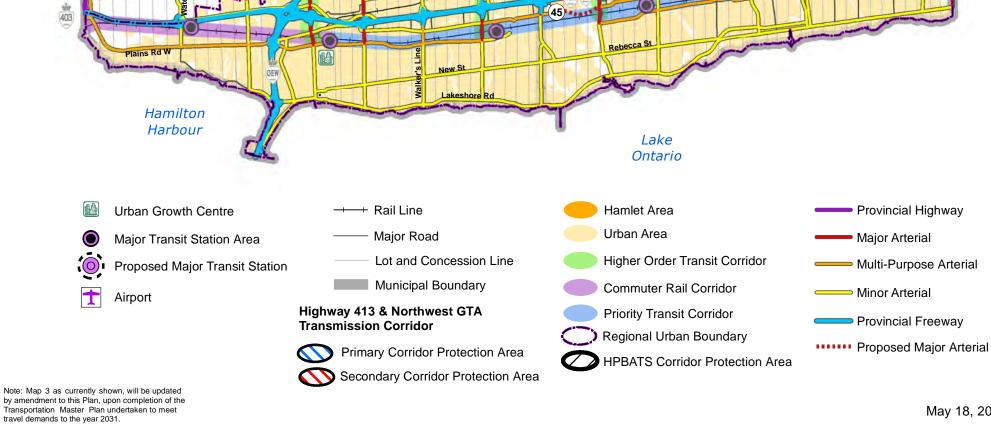
4 Rue du Fort Sorel-Tracy, Quebec Google

é de l'assurance bile du Québec...

Sorel Quebec Fresh Water Lake Shipping transfer to Salt Water Ocean Freighters for World Export Europe China etc.

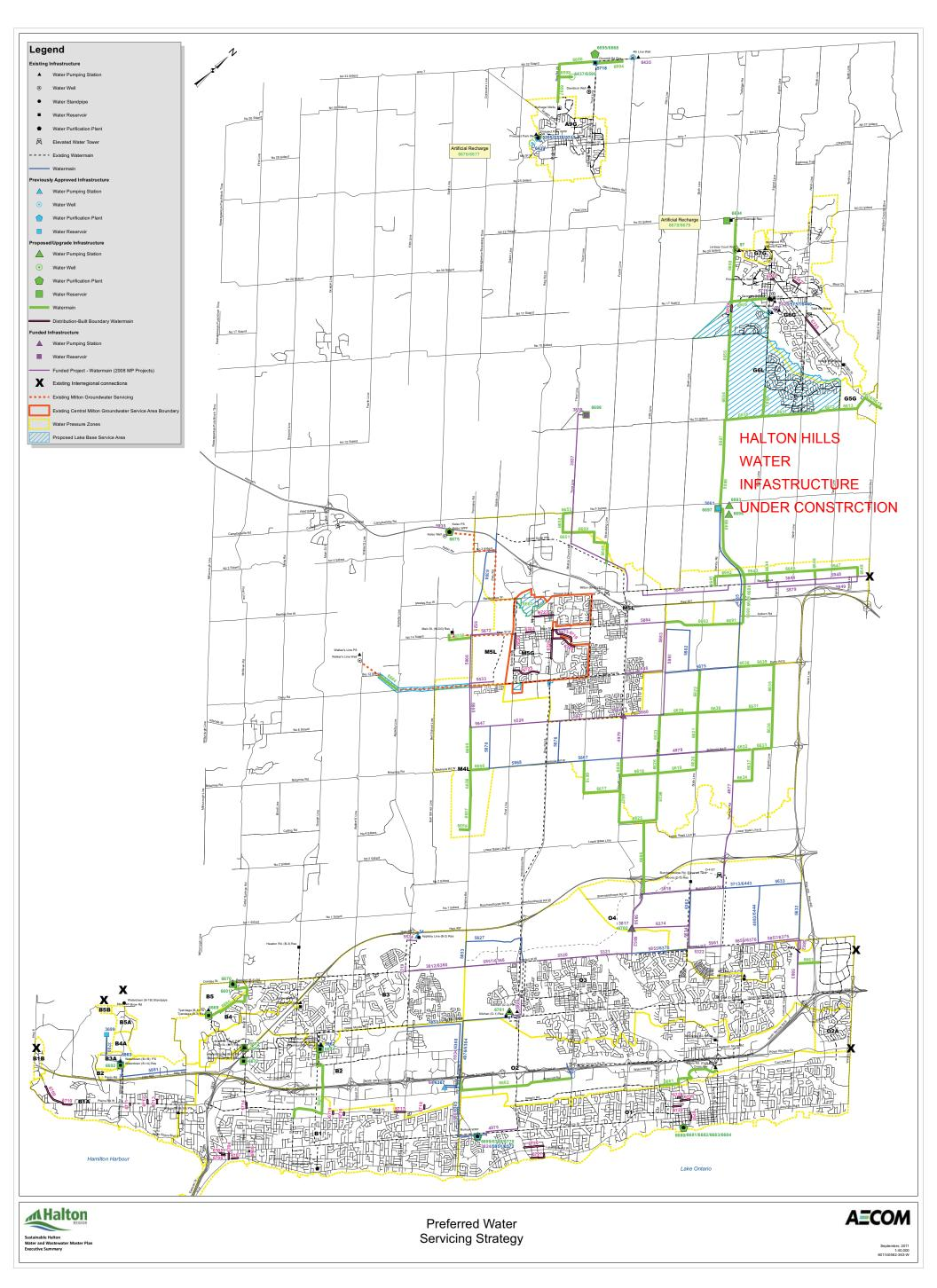
H





May 18, 2022

Attachment "E" Page 2 of 3



Attachment "E" Page 3 of 3

